

Precinct 7A Preferred Structure Plan

06 September 2011

architectus*

Introduction

Scott Duncan

Senior Strategic Planner, Wyong Shire Council



Workshop Objectives

- Finalise structure plan
- Move forward into preparation of Master Plan
- Develop lot configuration and development design controls

architectus"

21311||02:US**

Agenda

Introduction

Background

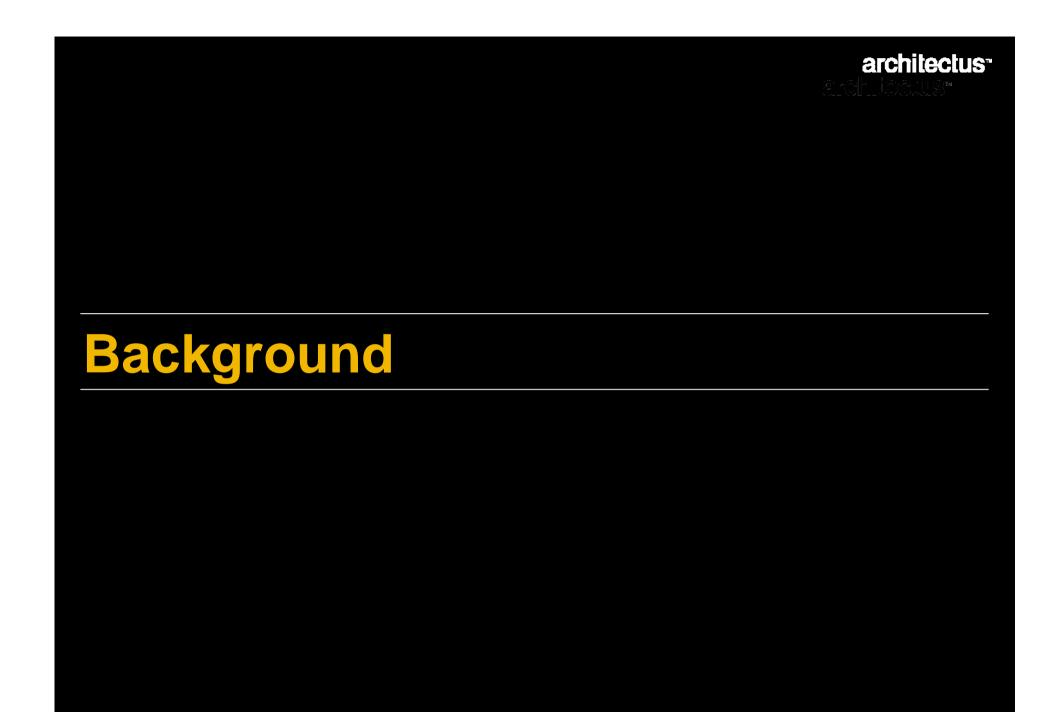
Charette Overview

Outcomes of Charette

Feedback from Council

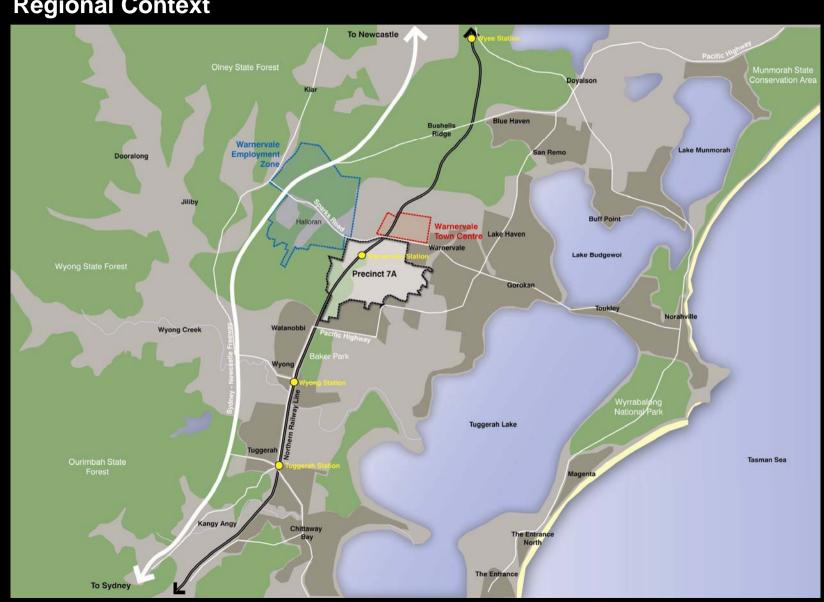
Preferred Structure Plan

Next Steps – The Master Plan





Regional Context



architectus*

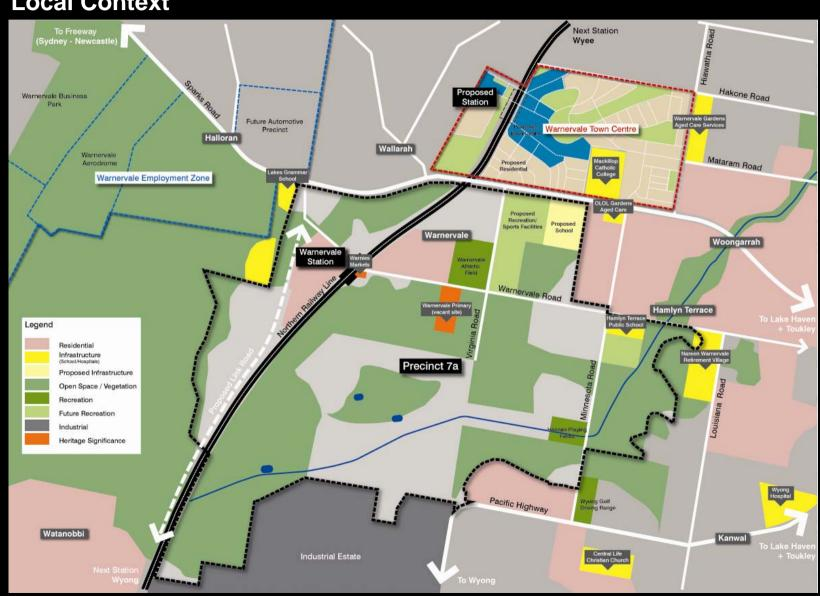
Existing Conditions Assessment

Site Location & Area

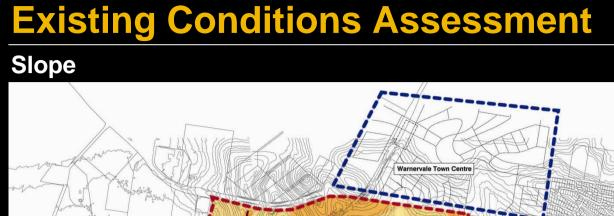


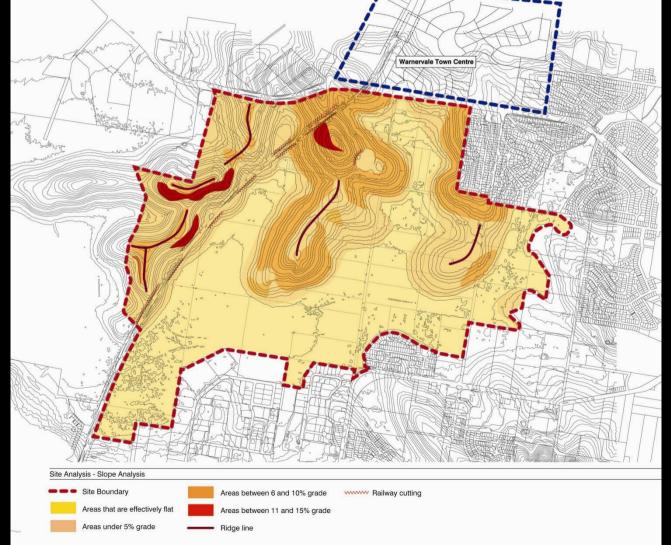


Local Context





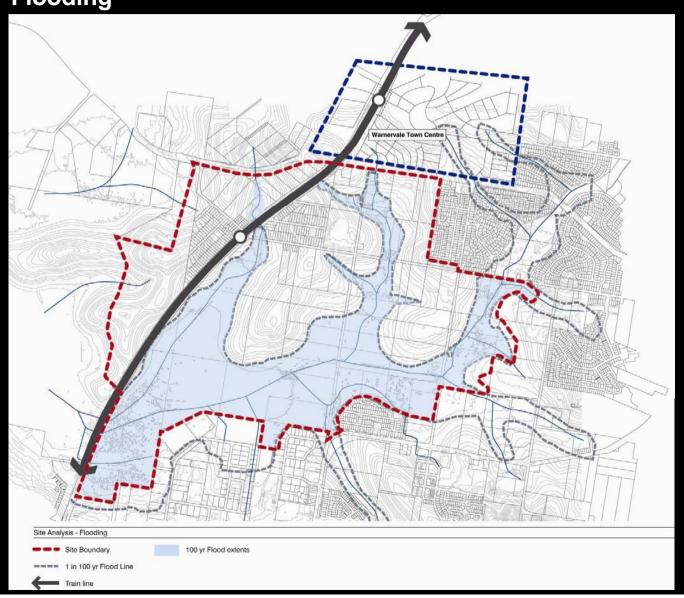




architectus**

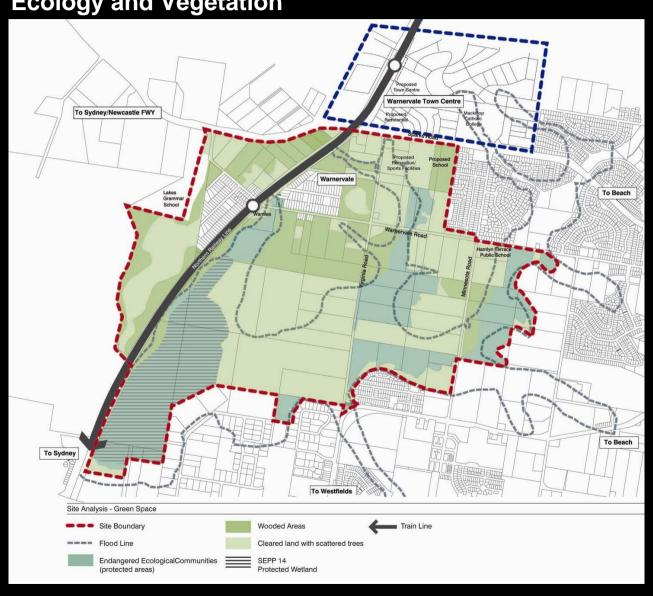
Existing Conditions Assessment





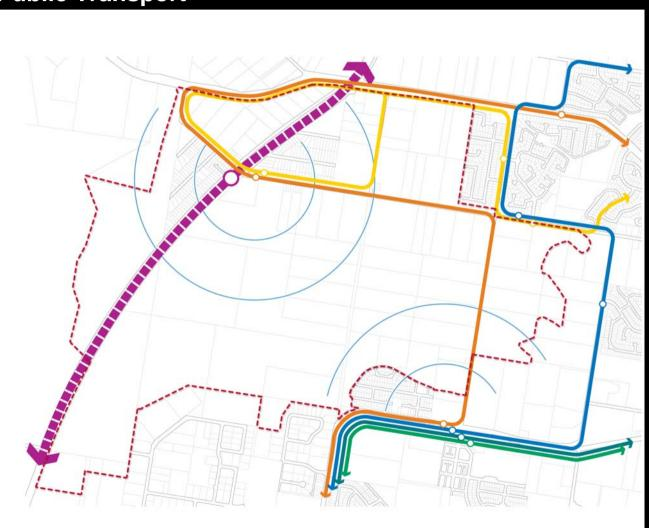


Ecology and Vegetation



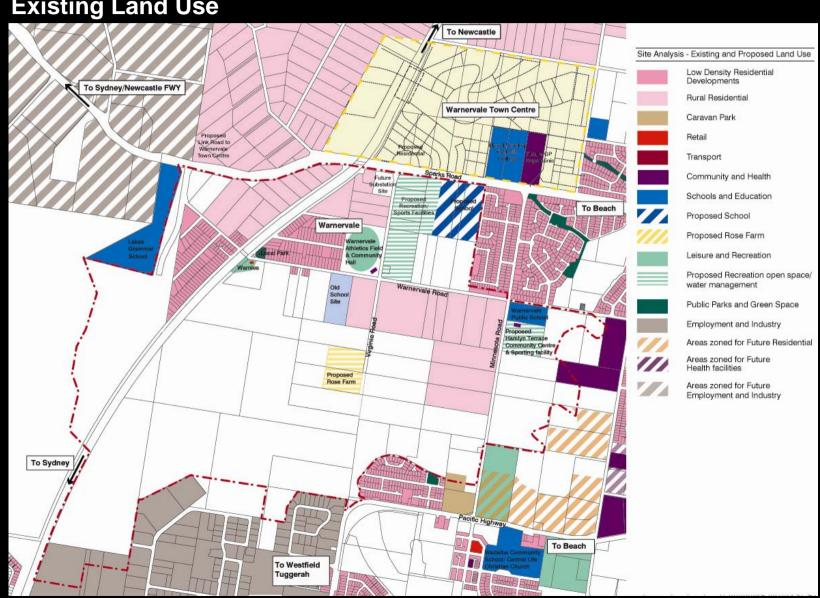


Public Transport





Existing Land Use





ardh.lo

Options Development

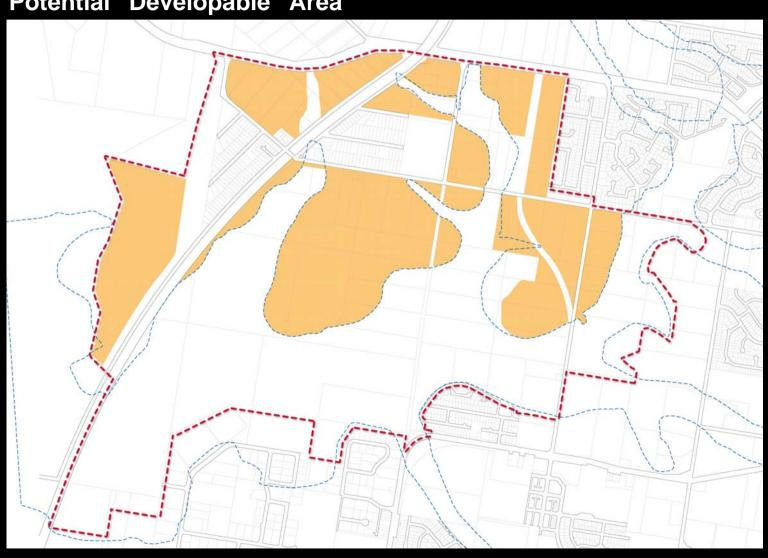
Key Considerations:

- Developable Area
- Precincts
- Green Connections
- Structural Principles
- Neighbourhood Centre Location
- Employment v's Residential
- Sparks Road Frontage
- Presence or absence of new road links

architectus**

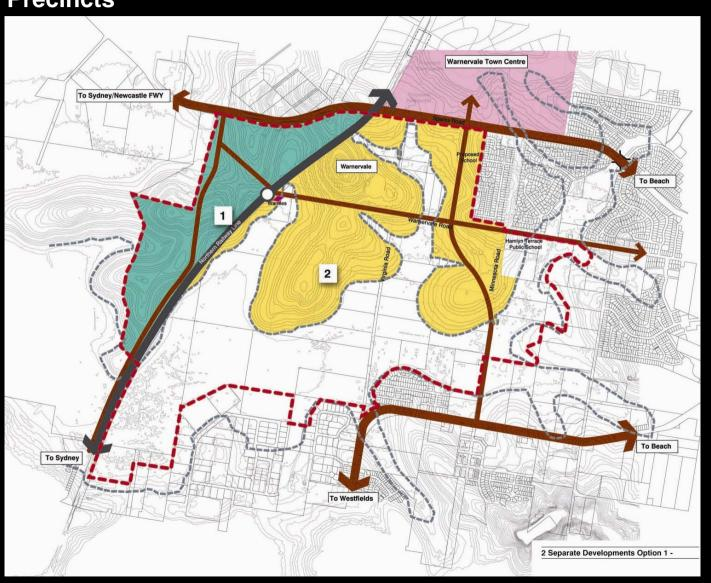
Options Development

Potential "Developable" Area

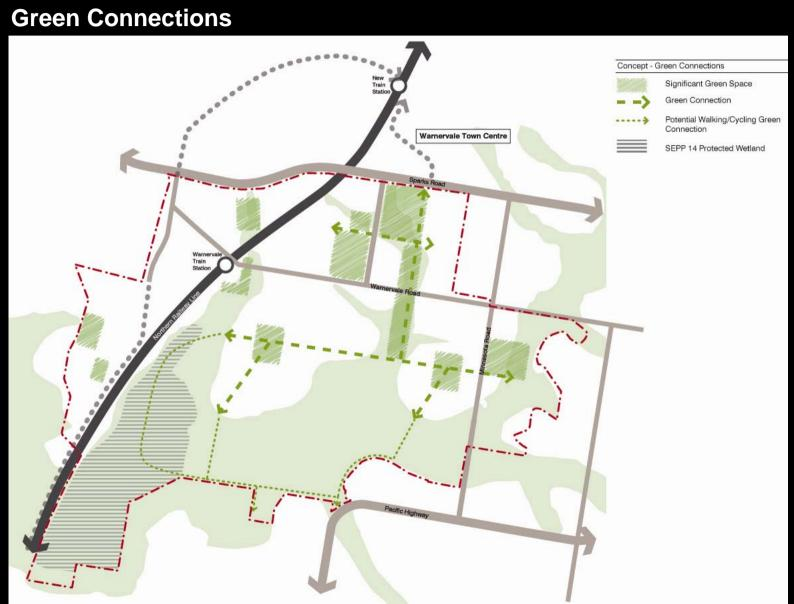




Precincts

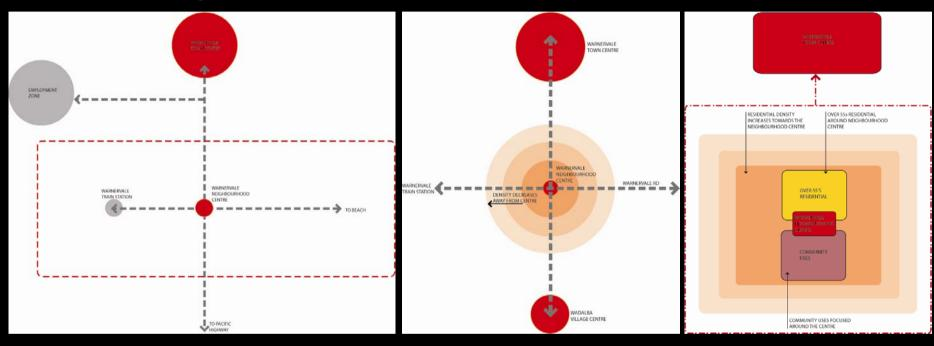








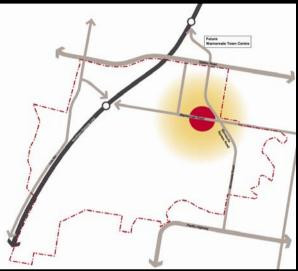
Structural Principles

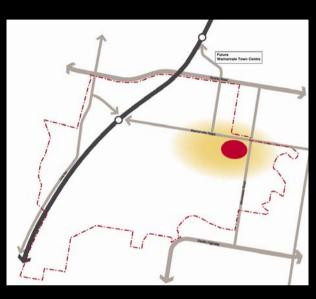




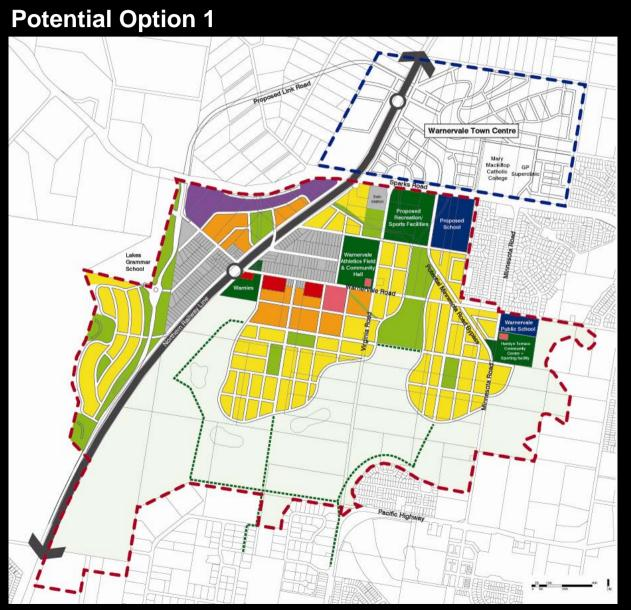
Neighbourhood Centre Location





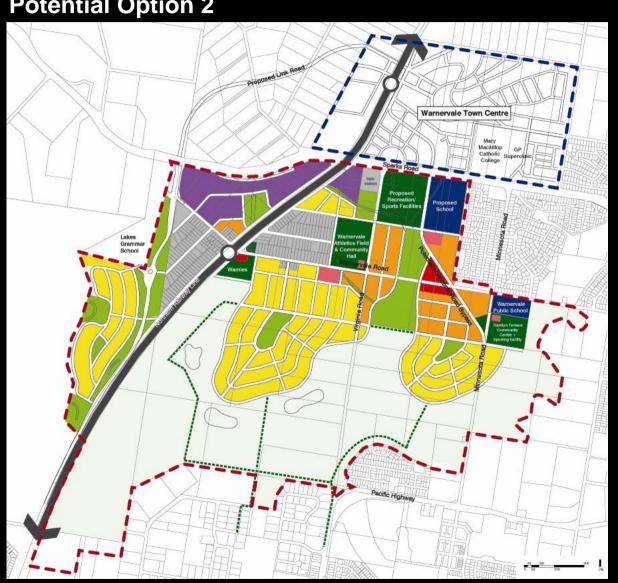






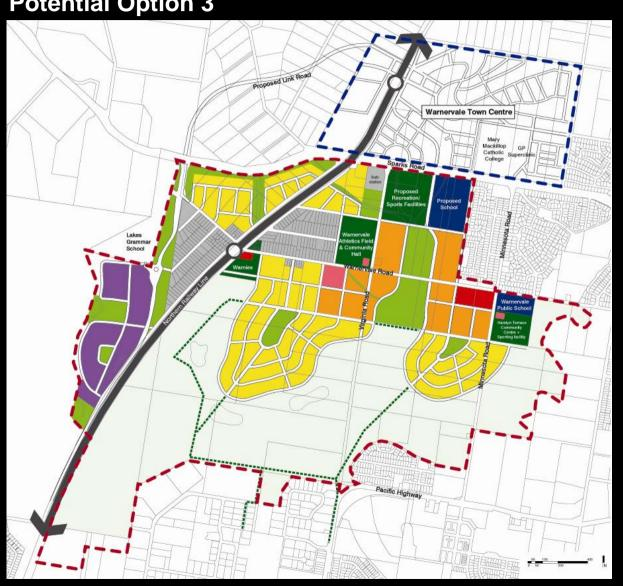


Potential Option 2





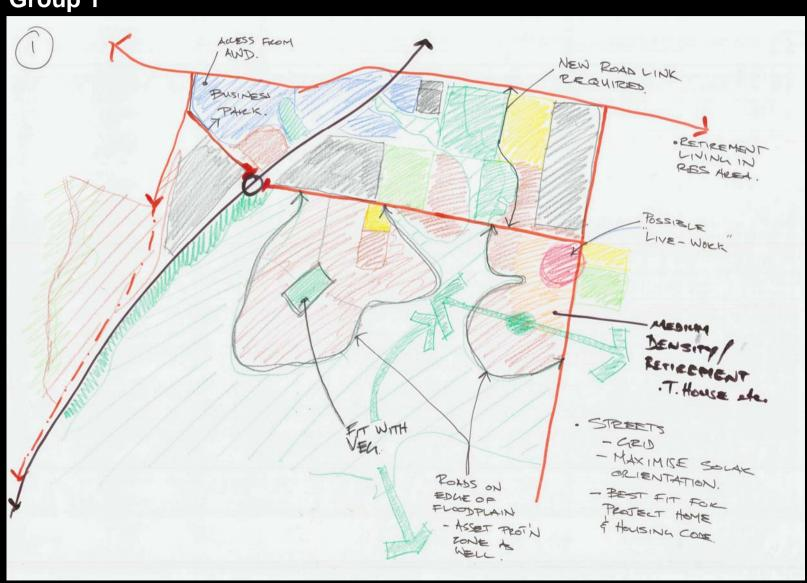
Potential Option 3

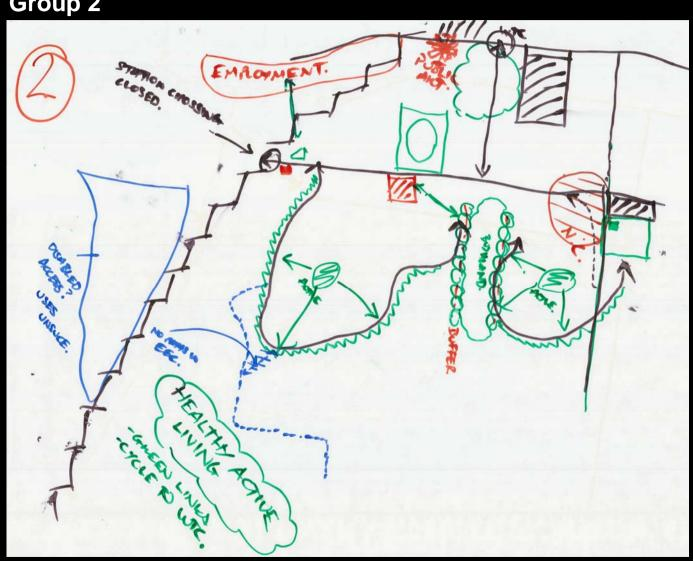


architectus"

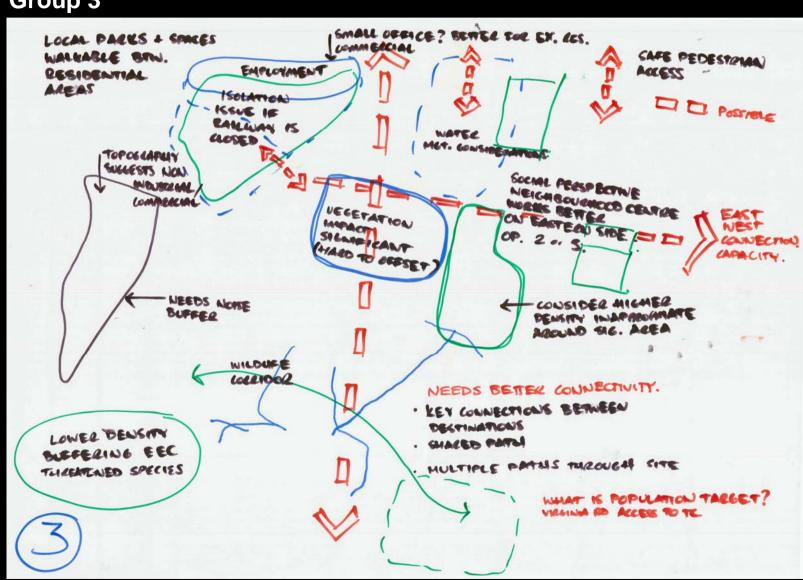
Charette Overview

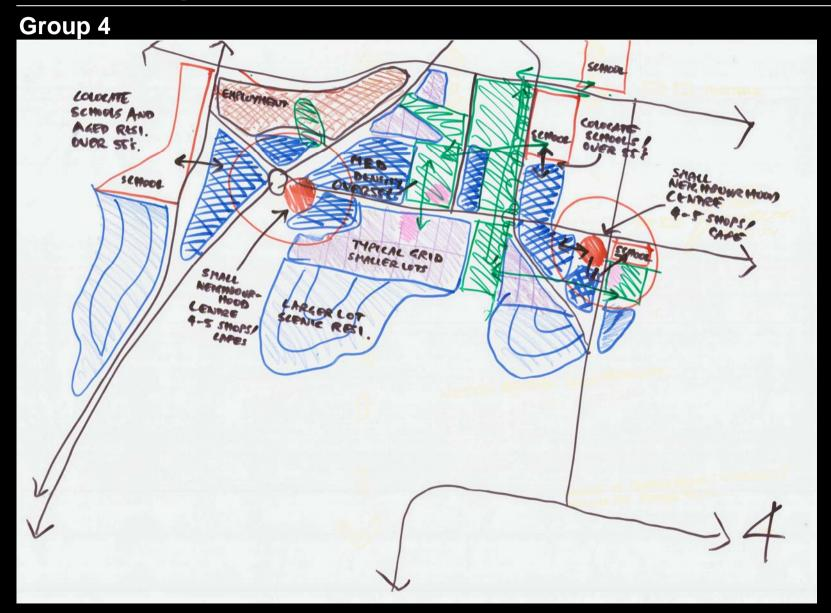
November 2010

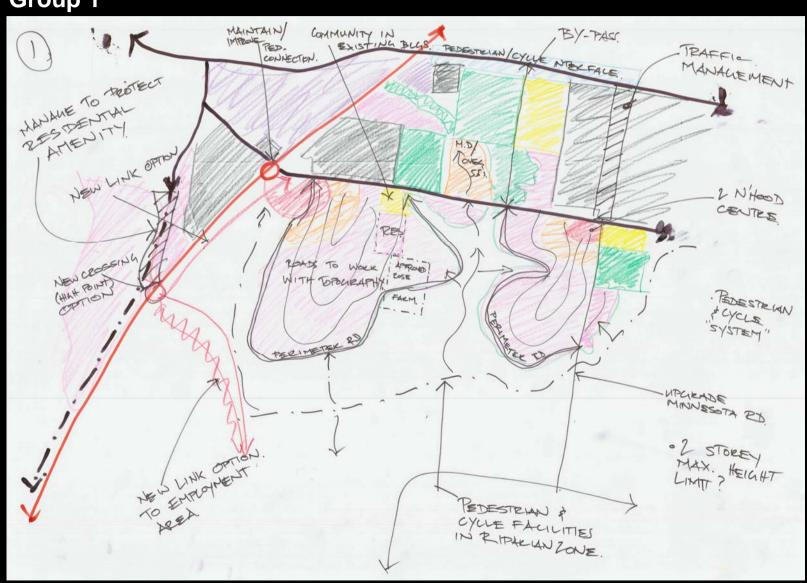


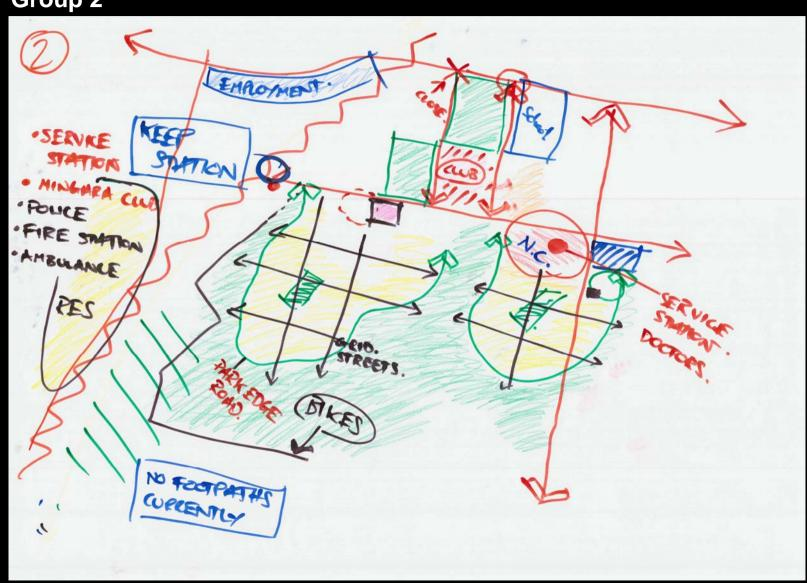


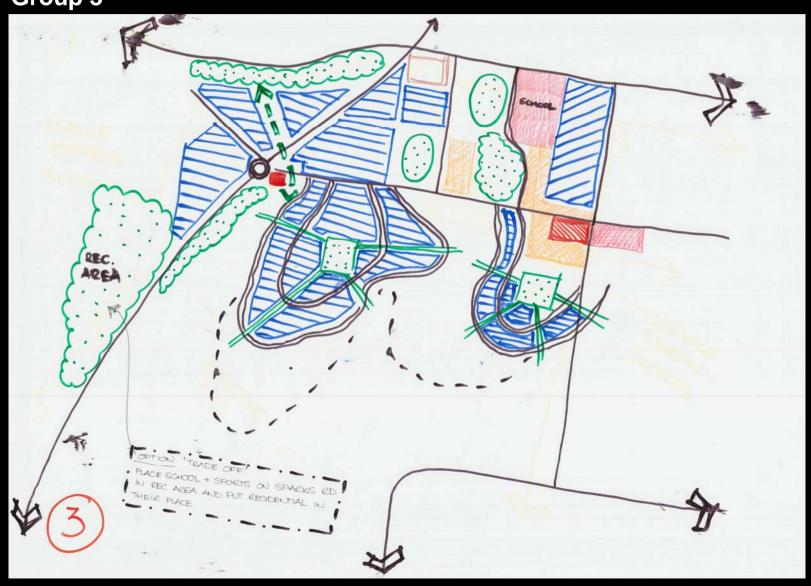


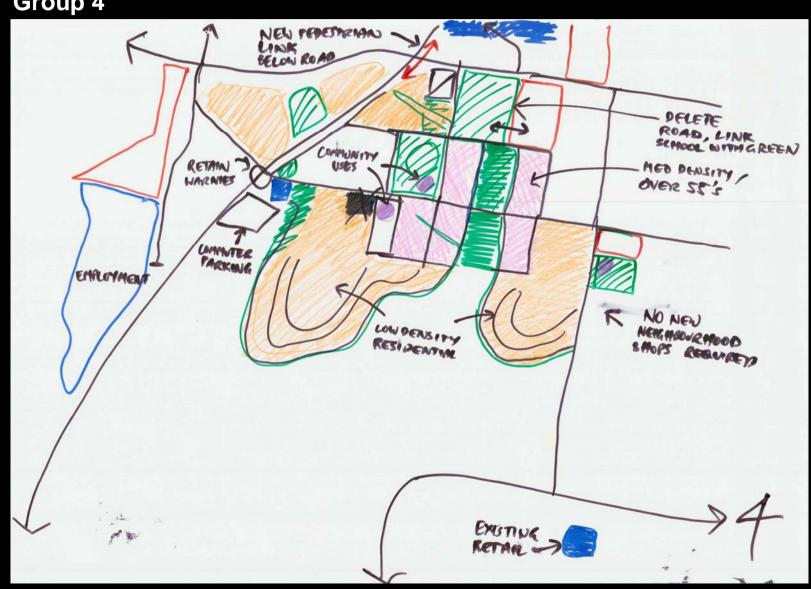




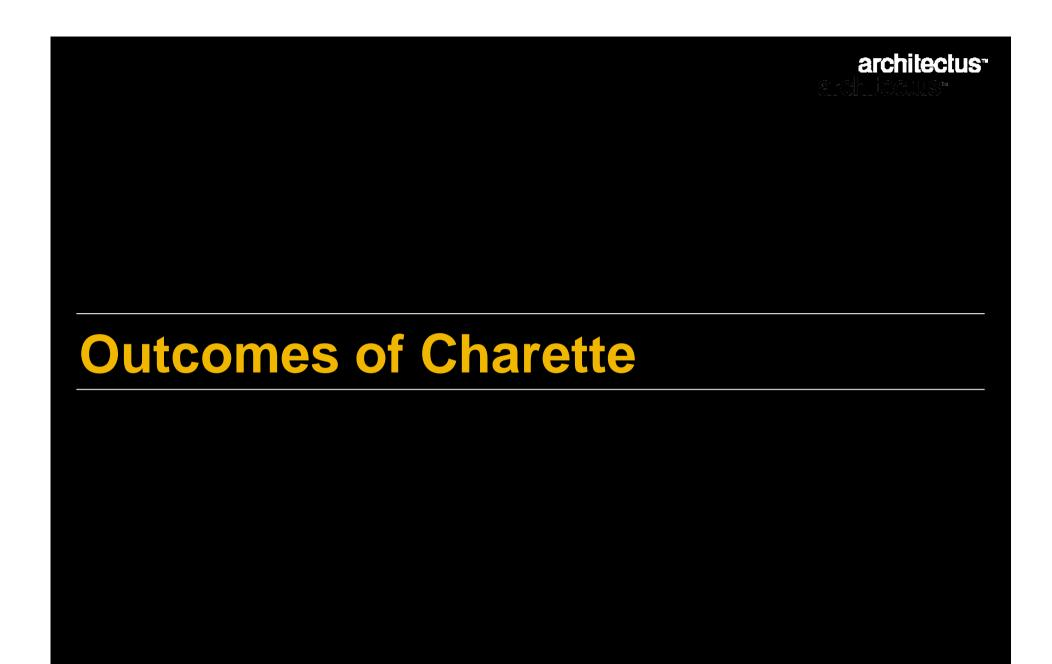














Key Issues Identified

Consistent themes

- Retain Warnies as the Neighbourhood Centre
- Park Edge Roads
- Connected green spaces with a mix of uses
- Prioritise bikes, pedestrians and healthy lifestyles
- Old school to facilitate community uses
- Maximise amenity of open spaces
- Pedestrian link (at least) across Warnervale Station
- Over 55's to be located around the Neighbourhood Centre



Key Issues Identified

Issues to be resolved

- Location and number of neighbourhood centres (1, 2 or more)
- Main traffic connection to Warnervale Town Centre. Direct or not?
- North-west and South-west employment/residential
- Street grid (NS/EW or with topography or both)
- Vehicular crossing over railway if level crossing is closed
- Number of connections/crossings to Sparks Rd



Feedback from Council



EXECUTIVE COMMENTS

- Pedestrian crossing over the railway line
- Possible vehicular crossing over railway line
- Delete the eastern neighbourhood centre
- Allow for 2 storey villas/dual occupancies at the train station
- Residential uses rather than playing fields on Sparks Rd
- Area South-west of the train line to be designated as employment uses



GENERAL COMMENTS:

BUILT FORM

- Mix of lot sizes to be determined
- No apartments design for townhouses/villas
- East of the Link Rd is to be residential
- Neighbourhood centre limited to 1ha
- Medium density (over 55's) require large bushfire setbacks







OPEN SPACE AND LANDSCAPE

• Landscape Buffer on busy roads for visual and noise amenity as well as 'no build' areas

ROADS

- Roads to bound all open spaces where possible
- Roads to be re-planned to avoid all EEC "Red Flag" areas

BICYCLE NETWORK

- Relocate bike track to avoid EEC
- Bicycle network requires further resolution to capitalise on amenity





TRANSPORT ENGINEERS

- Locate vehicular overpass north of Warnies
- Avoid 4-way intersections on Warnervale and Minnesota Roads
- Inclusion of roundabouts at selected intersections

BUSHFIRE CONSULTANTS

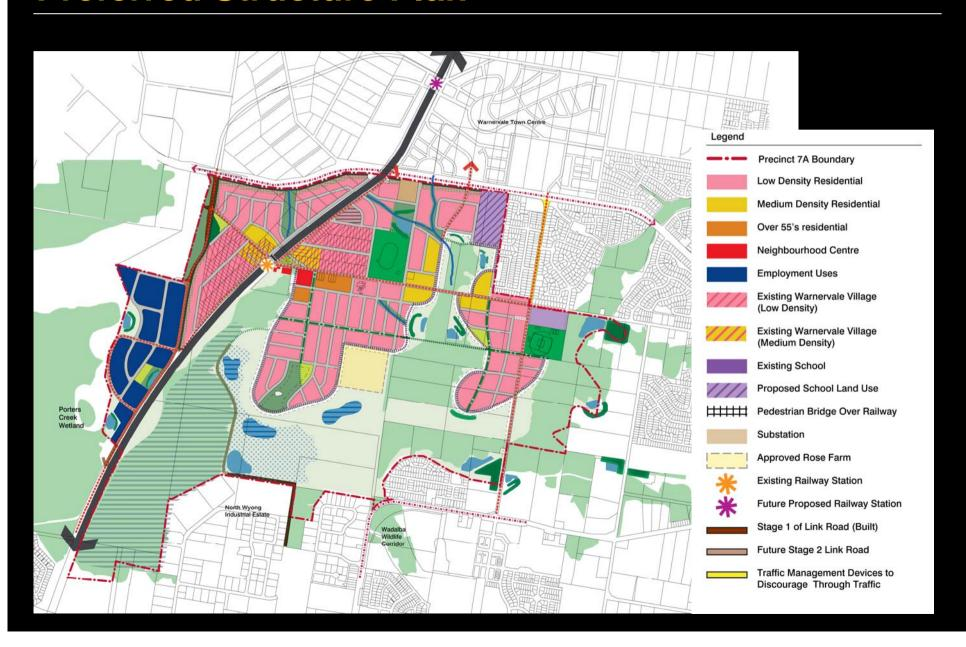
- Include a 43m asset protection zone around the EEC edge. This also applies to open spaces over 1ha.
- Even larger setback are required for aged care and schools





81. GN 1835.US™





Preferred Structure Plan: Design Principles

URBAN STRUCTURE & FRAMEWORK

- Maximise and build on site assets:
 - Open space network & vegetation
 - Warnevale Town Centre
 - Major transport infrastructure: train & road
 - Historic 'Warnies'
- Design to facilitate active, healthy & safe community
- Create a 'sense of place' appropriate to its context
- Provide diverse mix of residential options to appeal to a wide demographic including people with limited mobility
- Ensure ESD through quality urban design, landscaping, water management, solar orientation, built form design & construction.
- Create a benchmark development demonstrating new residential development on the Central Coast and NSW more widely.







Incorporate ESD

Preferred Structure Plan: Design Principles

LAND USE

- Mix of low & medium density residential to a maximum 2 stories with no residential flat buildings.
- A new employment zone along the proposed Link Road.
- A small neighbourhood centre will be established at 'Warnies.'
- A diverse range of green open spaces including usable parks and recreation sporting fields as well as conservation areas which will closed to the public.





Preferred Structure Plan: Design Principles

CONSERVATION OF NATURAL VALUES

- Developable area determined by avoiding and preserving the Endangered Ecological Conservation areas and natural water systems of the area.
- Incorporate Water Sensitive Urban Design measures throughout.
- Retain existing significant trees in parklands, the widened verges and medians of key streets, and within large lot setbacks where appropriate.
- Locate new parks to retain significant existing vegetation where possible.







Preferred Structure Plan: Design Principles

OPEN SPACE, LANDSCAPE AND DRAINAGE NETWORK

- Provide a network of green spaces connected with bike/pedestrian paths.
- Design the landscape and drainage network to protect and integrate with the regional green corridor running through the site.
- Provide a diverse range of accessible public open spaces including:
 - Parks with formalised structures and play equipment
 - Open parkland with grass and trees
 - Recreational playing fields
 - Landscaped buffers to major roads
- Maintain protected less accessible green spaces including:
 - Flood plain, wetlands and restoration areas
 - Constructed wetlands
 - Endangered Ecological Communities (EEC)







Preferred Structure Plan: Design Principles

OPEN SPACE, LANDSCAPE AND DRAINAGE NETWORK

- Incorporate views to open space to terminate streets where possible.
- Provide roads at the perimeter of all open spaces to maximise the public amenity and access to these spaces.







Preferred Structure Plan: Design Principles

STREETS

- Provide a connected and permeable roughly orthogonal grid of streets terminating with views towards open space where possible.
- Establish a hierarchy of streets which maximise convenience, amenity and safety for pedestrians, cyclists and cars.
- All streets to have on street parking, street trees and footpaths on both sides.
- Boulevards as key green link roads to include a central median with an additional row of trees.
- Minimise the use of roundabouts where ever possible and especially on local roads in residential areas as they are very difficult and dangerous for pedestrians and cyclists.
- Provide landscaped buffers for visual and acoustic privacy between residential areas and major roads.









Preferred Structure Plan: Design Principles

NEIGHBOURHOOD CENTRE

- Provide an active neighbourhood centre located near the train station with up to 10 local convenience shops.
- Ensure adequate convenient parking is provided immediately adjacent.
- Design shops and businesses to address the street with access from a north facing widened paved footpath with links them all together.
- Retain historic 'Warnies' as a centrepiece of the neighbourhood centre and build on this character with new buildings in a modern yet sympathetic manner.





Preferred Structure Plan: Design Principles

RESIDENTIAL DEVELOPMENT

- Provide a diverse range of housing types to appeal to different demographic groups including families, empty-nesters, couples, singles, and older people.
- Develop environmentally sustainable housing products that remain affordable and appropriate to the Wyong market.
- Include wider shallower blocks and generous side setbacks to maintain the feeling of space between houses while ensuring affordably prices lot sizes.
- Incorporate low scale medium density housing options including villas, town houses and 'big houses' but not residential flat buildings.
- Locate medium density housing in areas of maximum amenity such as overlooking parkland or near the neighbourhood centre and with good public transport access.







Preferred Structure Plan: Design Principles

EMPLOYMENT AREA

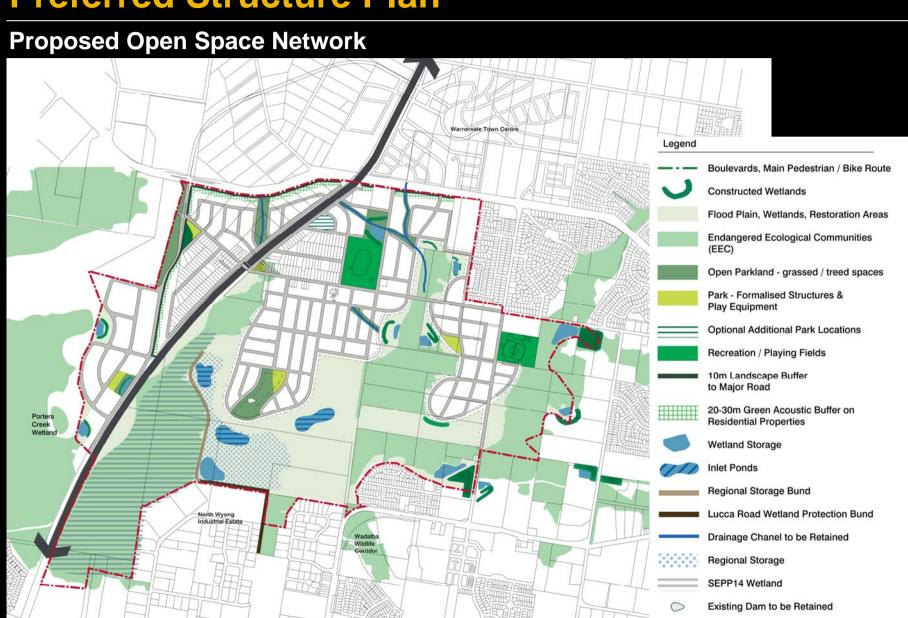
- Create amenity through maximising views towards the adjacent Porters Creek Wetland and beyond, as well as to the other open spaces and wetlands within the employment area.
- Capitalise on views to the south and west especially from more elevated areas.
- Provide generous tree lined streets with footpaths and on-street parking on both sides.
- Encourage the development of a quality employment/business park through the use of controls regarding setbacks, built form, parking behind buildings, landscaping, fencing and signage.



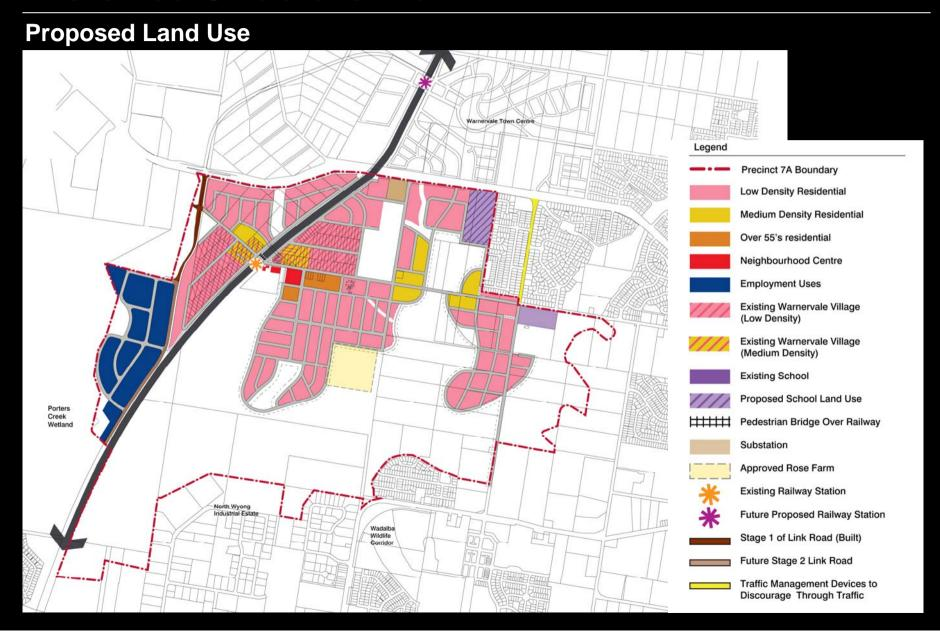




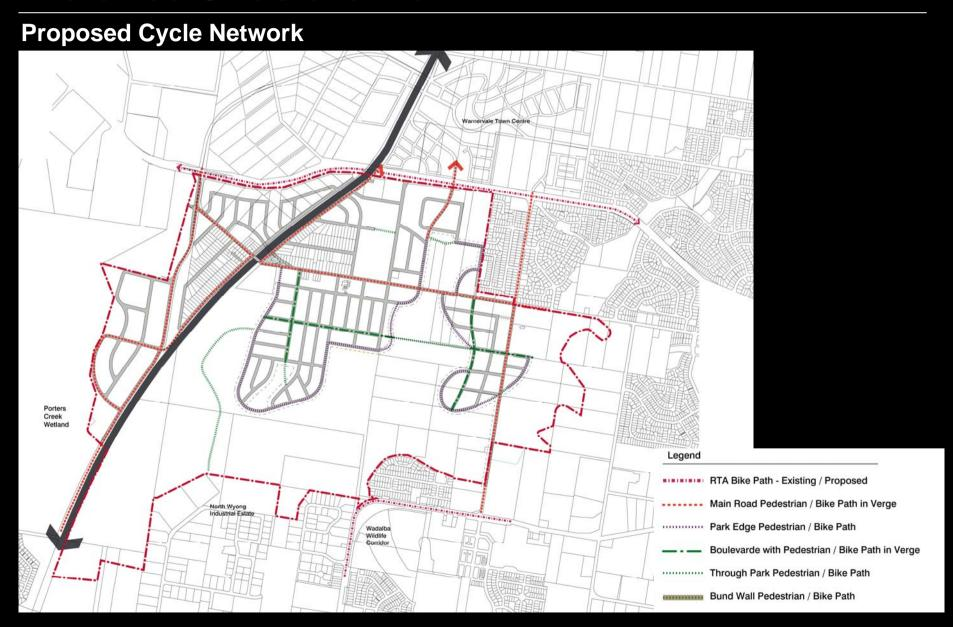



















Next Steps - The Master Plan

Master Plan Report

- 1. Introduction
- 2. Final Structure Plan
- 3. Illustrative Master Plan
- 4. Development Principles
- 5. Streets and Pedestrian / Cycle Access
- 6. Character Statements and Precedents
- 7. Typical Built Form Guidelines
- 8. Indicative Lot Layout
- 9. Area Schedule and Potential Yield
- 10. Sustainability Assessment